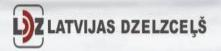
State Joint Stock Company LATVIJAS DZELZCEĻŠ

Network Statement of the Public-Use Railway Infrastructure of the State Joint Stock Company Latvijas Dzelzceļš

2018/2019

(approved by decision No. PP-2/10 of the Council of Presidents of 12 January 2018, as amended by letter No. L-6.5.1/11-2018 of AS "LatRailNet" of 29 March 2018, letter No.RSS-6.4.2./142-2018 of SIA"LDz ritošā sastāva serviss" dated 19 April 2018, letter No. L-6.3.1/08-2018 of AS "LatRailNet" dated 14 June 2018, letter No. 01/44 dated 26 April 2018 of AS "Daugavpils lokomotīvju remonta rūpnīca", letter No. 02/618 of 31 July 2018 by SIA "PortRail", letter No. 02-11/18 of 31 July 2018 by SIA "PortRail", letter No. 02-11/18 of AS "LatRailNet" dated 20 September 2018, letter No. L-6.3.1/13-2018 of AS "LatRailNet" dated 20 September 2018, by decision No. PP-1/1 of the Council of Presidents of 10 January 2019, letter No. L-6.3.1/70-2019 of AS "LatRailNet" dated 18 June 2019)



Preface

Pursuant to Section 28 of Railway Law and Cabinet Regulation No. 244 of 19 April 2016, Regulations on the Contents of The Public-Use Railway Infrastructure Network Statement, SJSC Latvijas Dzelzceļš, as the manager of a public-use railway infrastructure, is publishing the network statement of the public-use railway infrastructure managed by SJSC Latvijas Dzelzceļš for the annual working timetable of 2018/2019 (hereinafter – Network Statement).

Terms and abbreviations used in Network Statement:

LDz – State Joint Stock Company Latvijas Dzelzceļš;

LDz railway infrastructure – public-use railway infrastructure managed by SJSC Latvijas Dzelzceļš (also – LDz Network);

Manager – manager of the public-use railway infrastructure.

Other terms are used in accordance with the definitions contained in the Railway Law and other external laws and regulations.

Copyright

Regardless of the means used, no part of this document shall be reproduced, transmitted, copied, stored in an electronic search system or translated into another language without a prior written permission granted by LDz.

Trademarks

All trademarks used in the text belong to their owners and are used only as references: © VAS LDz, 2018.

1. GENERAL INFORMATION

1.1. Legal framework. Amendments to Network Statement

The Network Statement for 2018/2019 was approved by the Decision of the Council of Presidents of SJSC Latvijas Dzelzceļš No. PP-2/10 of 12 January 2018.

The Network Statement was prepared taking into account the laws and regulations that are in force on 1 January 2018.

If, after the approval of the Network Statement, any amendments are made to the legislation regulating the issues that are described in the Network Statement and that amend the scope of the rights/obligations of LDz, as well as to other legislation to which reference is made in this Network Statement, the respective legislation should be applied. In this case, the Network Statement may be amended within a reasonable time limit.

The Network Statement shall be amended and/or supplemented by including therein the information to be included in the Network Statement which has been received from third parties.

LDz may amend the Network Statement also in other justified cases.

1.2. Disclaimer

The section of the Network Statement containing the summary of the respective legislation is informative. Applicants for capacity allocation have a responsibility to acquaint themselves with the respective legislation and its amendments in the official publication Latvijas Vēstnesis. The legislation in force at the corresponding moment is applied.

The section of the Network Statement containing information provided by third parties or references to third-party websites is informative. LDz is not responsible for the content of this information and these websites.

LDz is not responsible for the consequences resulting from typing errors or incorrect understanding of the text and is not responsible for the railway infrastructure networks not managed by LDz and not included in this statement.

LDz has no obligation to inform every applicant for capacity allocation separately on the amendments to the Network Statement, as all of them can be found on LDz website <u>www.ldz.lv</u>.

1.3. Period and Area of Network Statement

The Network Statement covers the period of the annual working timetable from 9 December 2018 to 7 December 2019.

The Network Statement contains information on the planned services to be provided within the LDz railway infrastructure in the Republic of Latvia.

1.4. Structure of Network Statement

The Network Statement consists of:

- information on the Manager and performer of the Manager's essential functions;
- general information on the Network Statement (time period, area, structures);
- description of the LDz railway infrastructure;
- access conditions of the LDz infrastructure;
- requirements for obtaining an operating licence and safety certificate;
- charging and collection conditions;
- capacity allocation rules;
- information submitted by operators of service facility.

2. MANAGER AND PERFORMER OF THE MANAGER'S ESSENTIAL FUNCTIONS

2.1. Railway infrastructure manager – State Joint Stock Company Latvijas Dzelzceļš, registration number: 40003032065, registered office: 3 Gogoļa Street, Riga, Latvia, LV-1547, e-mail: info@ldz.lv.

Functions to be performed: the management of the railway infrastructure (railway infrastructure maintenance, development), planning, organizing, and supervising the traffic of trains and other rolling stock on the railway tracks within the managed infrastructure, and liability for the management of the control and safety systems.

2.2. Performer of the infrastructure manager's essential functions – Joint Stock Company LatRailNet, registration number: 40103361063, registered office: 16 Dzirnavu Street, Riga, Latvia, LV-1010, e-mail: <u>latrailnet@ldz.lv</u>.

Functions to be performed: decision-making on infrastructure capacity allocation, the allocation of train paths, including both the determination and evaluation of access and the allocation of individual train paths, as well as the decision-making on infrastructure charges, including the determination and collection of the charges.

3. DESCRIPTION OF THE LDz RAILWAY INFRASTRUCTURE

3.1. Lines of the LDz railway infrastructure

The LDz railway infrastructure lines registered in the register of the State railway administration in accordance with Cabinet Regulation No. 489 of 29 December 1998, National Registration and Inventory Procedure of the Railway Infrastructure (Railway Tracks).

registration index of the railwayRailway lineinfrastructure01Ventspils – Tukums II02Tukums II – Jelgava03Jelgava – Krustpils04Krustpils – Daugavpils05Daugavpils – Indra – State border06Riga Pasazieru – Krustpils07Krustpils – Rezekne II08Rezekne II – Zilupe – State border09State border – Karsava – Rezekne I10Rezekne I – Daugavpils11Daugavpils – Kurcums – State border12State border – Eglaine – Daugavpils13Track post on the 524th km – Track post on the 401st km14Riga Pasazieru – Lugazi – State border15Jelgava – Liepaja16Jelgava – Meitene – State border18Tornakalns – Tukums II19Zemitani – Skulte20Ciekurkalns – Riga-Krasta21Gluda – Renge – State border22Zasulauks – Bolderaja*24Riga Precu – Ergli**25Zemitani – Skulte26Track post on the 191st km – Track post on the 524th km***27Plavinas – Gulbene32Gulbene – Aluksne****36Jaunkalsnava – Veseta37Daugavpils junction branch lines38Rezekne junction branch lines38Rezekne junction branch lines32Bolderaja – Krievu sala	National	
railway infrastructureVentspils – Tukums II01Ventspils – Tukums II02Tukums II – Jelgava03Jelgava – Krustpils04Krustpils – Daugavpils05Daugavpils – Indra – State border06Riga Pasazieru – Krustpils07Krustpils – Rezekne II08Rezekne II – Zilupe – State border09State border – Karsava – Rezekne I10Rezekne I – Daugavpils11Daugavpils – Kurcums – State border12State border – Eglaine – Daugavpils13Track post on the 524th km – Track post on the 401st km14Riga Pasazieru – Jelgava15Jelgava – Meitene – State border17Riga Pasazieru – Lugazi – State border18Tornakalns – Tukums II19Zemitani – Skulte20Ciekurkalns – Riga-Krasta21Gluda – Renge – State border22Zasulauks – Bolderaja*24Riga Precu – Ergli**25Zemitani – Skirotava26Track post on the 191st km – Track post on the 524th km***27Plavinas – Gulbene32Gulbene – Aluksne****36Jaunkalsnava – Veseta37Daugavpils junction branch lines38Rezekne junction branch lines		Railway line
infrastructure01Ventspils – Tukums II02Tukums II – Jelgava03Jelgava – Krustpils04Krustpils – Daugavpils05Daugavpils – Indra – State border06Riga Pasazieru – Krustpils07Krustpils – Rezekne II08Rezekne II – Zilupe – State border09State border – Karsava – Rezekne I10Rezekne I – Daugavpils11Daugavpils – Kurcums – State border12State border – Eglaine – Daugavpils13Track post on the 524th km – Track post on the 401st km14Riga Pasazieru – Jelgava15Jelgava – Liepaja16Jelgava – Meitene – State border17Riga Pasazieru – Lugazi – State border18Tornakalns – Tukums II19Zemitani – Skulte20Ciekurkalns – Riga-Krasta21Gluda – Renge – State border22Zasulauks – Bolderaja*24Riga Precu – Ergli**25Zemitani – Skirotava26Track post on the 191st km – Track post on the 524th km***27Plavinas – Gulbene32Gulbene – Aluksne****36Jaunkalsnava – Veseta37Daugavpils junction branch lines38Rezekne junction branch lines		
01Ventspils – Tukums II02Tukums II – Jelgava03Jelgava – Krustpils04Krustpils – Daugavpils05Daugavpils – Indra – State border06Riga Pasazieru – Krustpils07Krustpils – Rezekne II08Rezekne II – Zilupe – State border09State border – Karsava – Rezekne I10Rezekne I – Daugavpils11Daugavpils – Kurcums – State border12State border – Eglaine – Daugavpils13Track post on the 524th km – Track post on the 401st km14Riga Pasazieru – Jelgava15Jelgava – Liepaja16Jelgava – Liepaja17Riga Pasazieru – Lugazi – State border18Tornakalns – Tukums II19Zemitani – Skulte20Ciekurkalns – Riga-Krasta21Gluda – Renge – State border22Zasulauks – Bolderaja*24Riga Precu – Ergli**25Zemitani – Skirotava26Track post on the 191st km – Track post on the 524th km***27Plavinas – Gulbene32Gulbene – Aluksne****36Jaunkalsnava – Veseta37Daugavpils junction branch lines38Rezekne junction branch lines	~	
02Tukums II – Jelgava03Jelgava – Krustpils04Krustpils – Daugavpils05Daugavpils – Indra – State border06Riga Pasazieru – Krustpils07Krustpils – Rezekne II08Rezekne II – Zilupe – State border09State border – Karsava – Rezekne I10Rezekne I – Daugavpils11Daugavpils – Kurcums – State border12State border – Eglaine – Daugavpils13Track post on the 524th km – Track post on the 401st km14Riga Pasazieru – Jelgava15Jelgava – Liepaja16Jelgava – Meitene – State border17Riga Pasazieru – Lugazi – State border18Tornakalns – Tukums II19Zemitani – Skulte20Ciekurkalns – Riga-Krasta21Gluda – Renge – State border22Zasulauks – Bolderaja*24Riga Precu – Ergli**25Zemitani – Skirtava26Track post on the 191st km – Track post on the 524th km***27Plavinas – Gulbene32Gulbene – Aluksne****36Jaunkalsnava – Veseta37Daugavpils junction branch lines38Rezekne junction branch lines		
03Jelgava – Krustpils04Krustpils – Daugavpils05Daugavpils – Indra – State border06Riga Pasazieru – Krustpils07Krustpils – Rezekne II08Rezekne II – Zilupe – State border09State border – Karsava – Rezekne I10Rezekne I – Daugavpils11Daugavpils – Kurcums – State border12State border – Eglaine – Daugavpils13Track post on the 524th km – Track post on the 401st km14Riga Pasazieru – Jelgava15Jelgava – Liepaja16Jelgava – Liepaja17Riga Pasazieru – Lugazi – State border18Tornakalns – Tukums II19Zemitani – Skulte20Ciekurkalns – Riga-Krasta21Gluda – Renge – State border22Zasulauks – Bolderaja*24Riga Precu – Ergli**25Zemitani – Skirotava26Track post on the 191st km – Track post on the 524th km***27Plavinas – Gulbene32Gulbene – Aluksne****36Jaunkalsnava – Veseta37Daugavpils junction branch lines38Rezekne junction branch lines		*
04Krustpils – Daugavpils05Daugavpils – Indra – State border06Riga Pasazieru – Krustpils07Krustpils – Rezekne II08Rezekne II – Zilupe – State border09State border – Karsava – Rezekne I10Rezekne I – Daugavpils11Daugavpils – Kurcums – State border12State border – Eglaine – Daugavpils13Track post on the 524th km – Track post on the 401st km14Riga Pasazieru – Jelgava15Jelgava – Liepaja16Jelgava – Meitene – State border17Riga Pasazieru – Lugazi – State border18Tornakalns – Tukums II19Zemitani – Skulte20Ciekurkalns – Riga-Krasta21Gluda – Renge – State border22Zasulauks – Bolderaja*24Riga Precu – Ergli**25Zemitani – Skutotava26Track post on the 191st km – Track post on the 524th km***27Plavinas – Gulbene32Gulbene – Aluksne****36Jaunkalsnava – Veseta37Daugavpils junction branch lines38Rezekne junction branch lines		
05Daugavpils – Intra – State border06Riga Pasazieru – Krustpils07Krustpils – Rezekne II08Rezekne II – Zilupe – State border09State border – Karsava – Rezekne I10Rezekne I – Daugavpils11Daugavpils – Kurcums – State border12State border – Eglaine – Daugavpils13Track post on the 524th km – Track post on the 401st km14Riga Pasazieru – Jelgava15Jelgava – Liepaja16Jelgava – Meitene – State border17Riga Pasazieru – Lugazi – State border18Tornakalns – Tukums II19Zemitani – Skulte20Ciekurkalns – Riga-Krasta21Gluda – Renge – State border22Zasulauks – Bolderaja*24Riga Precu – Ergli**25Zemitani – Skutotava26Track post on the 191st km – Track post on the 524th km***27Plavinas – Gulbene32Gulbene – Aluksne****36Jaunkalsnava – Veseta37Daugavpils junction branch lines38Rezekne junction branch lines		
06Riga Pasazieru – Krustpils07Krustpils – Rezekne II08Rezekne II – Zilupe – State border09State border – Karsava – Rezekne I10Rezekne I – Daugavpils11Daugavpils – Kurcums – State border12State border – Eglaine – Daugavpils13Track post on the 524th km – Track post on the 401st km14Riga Pasazieru – Jelgava15Jelgava – Liepaja16Jelgava – Meitene – State border17Riga Pasazieru – Lugazi – State border18Tornakalns – Tukums II19Zemitani – Skulte20Ciekurkalns – Riga-Krasta21Gluda – Renge – State border22Zasulauks – Bolderaja*24Riga Precu – Ergli**25Zemitani – Skirotava26Track post on the 191st km – Track post on the 524th km***27Plavinas – Gulbene32Gulbene – Aluksne****36Jaunkalsnava – Veseta37Daugavpils junction branch lines38Rezekne junction branch lines		
07Krustpils – Rezekne II08Rezekne II – Zilupe – State border09State border – Karsava – Rezekne I10Rezekne I – Daugavpils11Daugavpils – Kurcums – State border12State border – Eglaine – Daugavpils13Track post on the 524th km – Track post on the 401st km14Riga Pasazieru – Jelgava15Jelgava – Liepaja16Jelgava – Meitene – State border17Riga Pasazieru – Lugazi – State border18Tornakalns – Tukums II19Zemitani – Skulte20Ciekurkalns – Riga-Krasta21Gluda – Renge – State border22Zasulauks – Bolderaja*24Riga Precu – Ergli**25Zemitani – Skirotava26Track post on the 191st km – Track post on the 524th km***27Plavinas – Gulbene32Gulbene – Aluksne****36Jaunkalsnava – Veseta37Daugavpils junction branch lines38Rezekne junction branch lines		
08Rezekne II – Zilupe – State border09State border – Karsava – Rezekne I10Rezekne I – Daugavpils11Daugavpils – Kurcums – State border12State border – Eglaine – Daugavpils13Track post on the 524th km – Track post on the 401st km14Riga Pasazieru – Jelgava15Jelgava – Liepaja16Jelgava – Meitene – State border17Riga Pasazieru – Lugazi – State border18Tornakalns – Tukums II19Zemitani – Skulte20Ciekurkalns – Riga-Krasta21Gluda – Renge – State border22Zasulauks – Bolderaja*24Riga Precu – Ergli**25Zemitani – Skirotava26Track post on the 191st km – Track post on the 524th km***27Plavinas – Gulbene32Gulbene – Aluksne****36Jaunkalsnava – Veseta37Daugavpils junction branch lines38Rezekne junction branch lines		
09State border – Karsava – Rezekne I10Rezekne I – Daugavpils11Daugavpils – Kurcums – State border12State border – Eglaine – Daugavpils13Track post on the 524th km – Track post on the 401st km14Riga Pasazieru – Jelgava15Jelgava – Liepaja16Jelgava – Meitene – State border17Riga Pasazieru – Lugazi – State border18Tornakalns – Tukums II19Zemitani – Skulte20Ciekurkalns – Riga-Krasta21Gluda – Renge – State border22Zasulauks – Bolderaja*24Riga Precu – Ergli**25Zemitani – Skirotava26Track post on the 191st km – Track post on the 524th km***27Plavinas – Gulbene32Gulbene – Aluksne****36Jaunkalsnava – Veseta37Daugavpils junction branch lines38Rezekne junction branch lines		
10Rezekne I – Daugavpils11Daugavpils – Kurcums – State border12State border – Eglaine – Daugavpils13Track post on the 524th km – Track post on the 401st km14Riga Pasazieru – Jelgava15Jelgava – Liepaja16Jelgava – Meitene – State border17Riga Pasazieru – Lugazi – State border18Tornakalns – Tukums II19Zemitani – Skulte20Ciekurkalns – Riga-Krasta21Gluda – Renge – State border22Zasulauks – Bolderaja*24Riga Precu – Ergli**25Zemitani – Skirotava26Track post on the 191st km – Track post on the 524th km***27Plavinas – Gulbene32Gulbene – Aluksne****36Jaunkalsnava – Veseta37Daugavpils junction branch lines38Rezekne junction branch lines		
11Daugavpils – Kurcums – State border12State border – Eglaine – Daugavpils13Track post on the 524th km – Track post on the 401st km14Riga Pasazieru – Jelgava15Jelgava – Liepaja16Jelgava – Meitene – State border17Riga Pasazieru – Lugazi – State border18Tornakalns – Tukums II19Zemitani – Skulte20Ciekurkalns – Riga-Krasta21Gluda – Renge – State border22Zasulauks – Bolderaja*24Riga Precu – Ergli**25Zemitani – Skirotava26Track post on the 191st km – Track post on the 524th km***27Plavinas – Gulbene32Gulbene – Aluksne****36Jaunkalsnava – Veseta37Daugavpils junction branch lines38Rezekne junction branch lines		State border – Karsava – Rezekne I
12State border – Eglaine – Daugavpils13Track post on the 524th km – Track post on the 401st km14Riga Pasazieru – Jelgava15Jelgava – Liepaja16Jelgava – Meitene – State border17Riga Pasazieru – Lugazi – State border18Tornakalns – Tukums II19Zemitani – Skulte20Ciekurkalns – Riga-Krasta21Gluda – Renge – State border22Zasulauks – Bolderaja*24Riga Precu – Ergli**25Zemitani – Skirotava26Track post on the 191st km – Track post on the 524th km***36Jaunkalsnava – Veseta37Daugavpils junction branch lines38Rezekne junction branch lines	10	
13Track post on the 524th km – Track post on the 401st km14Riga Pasazieru – Jelgava15Jelgava – Liepaja16Jelgava – Meitene – State border17Riga Pasazieru – Lugazi – State border18Tornakalns – Tukums II19Zemitani – Skulte20Ciekurkalns – Riga-Krasta21Gluda – Renge – State border22Zasulauks – Bolderaja*24Riga Precu – Ergli**25Zemitani – Skirotava26Track post on the 191st km – Track post on the 524th km***37Daugavpils junction branch lines38Rezekne junction branch lines		Daugavpils – Kurcums – State border
14Riga Pasazieru – Jelgava15Jelgava – Liepaja16Jelgava – Meitene – State border17Riga Pasazieru – Lugazi – State border18Tornakalns – Tukums II19Zemitani – Skulte20Ciekurkalns – Riga-Krasta21Gluda – Renge – State border22Zasulauks – Bolderaja*24Riga Precu – Ergli**25Zemitani – Skirotava26Track post on the 191st km – Track post on the 524th km***27Plavinas – Gulbene32Gulbene – Aluksne****36Jaunkalsnava – Veseta37Daugavpils junction branch lines38Rezekne junction branch lines		<u> </u>
15Jelgava – Liepaja16Jelgava – Meitene – State border17Riga Pasazieru – Lugazi – State border18Tornakalns – Tukums II19Zemitani – Skulte20Ciekurkalns – Riga-Krasta21Gluda – Renge – State border22Zasulauks – Bolderaja*24Riga Precu – Ergli**25Zemitani – Skirotava26Track post on the 191st km – Track post on the 524th km***27Plavinas – Gulbene32Gulbene – Aluksne****36Jaunkalsnava – Veseta37Daugavpils junction branch lines38Rezekne junction branch lines	13	Track post on the 524th km – Track post on the 401st km
16Jelgava – Meitene – State border17Riga Pasazieru – Lugazi – State border18Tornakalns – Tukums II19Zemitani – Skulte20Ciekurkalns – Riga-Krasta21Gluda – Renge – State border22Zasulauks – Bolderaja*24Riga Precu – Ergli**25Zemitani – Skirotava26Track post on the 191st km – Track post on the 524th km***27Plavinas – Gulbene32Gulbene – Aluksne****36Jaunkalsnava – Veseta37Daugavpils junction branch lines38Rezekne junction branch lines	14	Riga Pasazieru – Jelgava
17Riga Pasazieru – Lugazi – State border18Tornakalns – Tukums II19Zemitani – Skulte20Ciekurkalns – Riga-Krasta21Gluda – Renge – State border22Zasulauks – Bolderaja*24Riga Precu – Ergli**25Zemitani – Skirotava26Track post on the 191st km – Track post on the 524th km***27Plavinas – Gulbene32Gulbene – Aluksne****36Jaunkalsnava – Veseta37Daugavpils junction branch lines38Rezekne junction branch lines	15	Jelgava – Liepaja
18Tornakalns – Tukums II19Zemitani – Skulte20Ciekurkalns – Riga-Krasta21Gluda – Renge – State border22Zasulauks – Bolderaja*24Riga Precu – Ergli**25Zemitani – Skirotava26Track post on the 191st km – Track post on the 524th km***27Plavinas – Gulbene32Gulbene – Aluksne****36Jaunkalsnava – Veseta37Daugavpils junction branch lines38Rezekne junction branch lines	16	Jelgava – Meitene – State border
19Zemitani – Skulte20Ciekurkalns – Riga-Krasta21Gluda – Renge – State border22Zasulauks – Bolderaja*24Riga Precu – Ergli**25Zemitani – Skirotava26Track post on the 191st km – Track post on the 524th km***27Plavinas – Gulbene32Gulbene – Aluksne****36Jaunkalsnava – Veseta37Daugavpils junction branch lines38Rezekne junction branch lines	17	Riga Pasazieru – Lugazi – State border
20Ciekurkalns – Riga-Krasta21Gluda – Renge – State border22Zasulauks – Bolderaja*24Riga Precu – Ergli**25Zemitani – Skirotava26Track post on the 191st km – Track post on the 524th km***27Plavinas – Gulbene32Gulbene – Aluksne****36Jaunkalsnava – Veseta37Daugavpils junction branch lines38Rezekne junction branch lines	18	Tornakalns – Tukums II
21Gluda – Renge – State border22Zasulauks – Bolderaja*24Riga Precu – Ergli**25Zemitani – Skirotava26Track post on the 191st km – Track post on the 524th km***27Plavinas – Gulbene32Gulbene – Aluksne****36Jaunkalsnava – Veseta37Daugavpils junction branch lines38Rezekne junction branch lines	19	Zemitani – Skulte
22Zasulauks – Bolderaja*24Riga Precu – Ergli**25Zemitani – Skirotava26Track post on the 191st km – Track post on the 524th km***27Plavinas – Gulbene32Gulbene – Aluksne****36Jaunkalsnava – Veseta37Daugavpils junction branch lines38Rezekne junction branch lines	20	Ciekurkalns – Riga-Krasta
22Zasulauks – Bolderaja*24Riga Precu – Ergli**25Zemitani – Skirotava26Track post on the 191st km – Track post on the 524th km***27Plavinas – Gulbene32Gulbene – Aluksne****36Jaunkalsnava – Veseta37Daugavpils junction branch lines38Rezekne junction branch lines	21	Gluda – Renge – State border
25Zemitani – Skirotava26Track post on the 191st km – Track post on the 524th km***27Plavinas – Gulbene32Gulbene – Aluksne****36Jaunkalsnava – Veseta37Daugavpils junction branch lines38Rezekne junction branch lines	22	
26Track post on the 191st km – Track post on the 524th km***27Plavinas – Gulbene32Gulbene – Aluksne****36Jaunkalsnava – Veseta37Daugavpils junction branch lines38Rezekne junction branch lines	24	Riga Precu – Ergli**
27 Plavinas – Gulbene 32 Gulbene – Aluksne**** 36 Jaunkalsnava – Veseta 37 Daugavpils junction branch lines 38 Rezekne junction branch lines	25	Zemitani – Skirotava
27Plavinas – Gulbene32Gulbene – Aluksne****36Jaunkalsnava – Veseta37Daugavpils junction branch lines38Rezekne junction branch lines	26	Track post on the 191st km – Track post on the 524th km***
36Jaunkalsnava – Veseta37Daugavpils junction branch lines38Rezekne junction branch lines	27	
37Daugavpils junction branch lines38Rezekne junction branch lines	32	Gulbene – Aluksne****
38 Rezekne junction branch lines	36	Jaunkalsnava – Veseta
38 Rezekne junction branch lines	37	Daugavpils junction branch lines
	38	

* – the section Lacupe – Ilguciems open only for the shunting working;

** – traffic is open in the section between the Skirotava (A and Janavarti parks) and Riga Precu. The section Riga Precu – Sauriesi open only for the shunting working;

*** – traffic is open in the section between the Track post on the 191st km and Track post on the 383rd km;

**** – narrow gauge railway line.

(As amended by decision No. PP-1/1 of the Council of Presidents of 10 January 2019)

3.2. Access conditions of the LDz infrastructure

3.2.1. Scheme of the LDz railway infrastructure network

The Scheme of the LDz railway network is provided in Annex 1 of the Network Statement.

3.2.2. Traffic capacity and provisions for traffic volume of railway lines

The traffic capacity and provisions for traffic volume of railway lines are provided in Annex 2 of the Network Statement.

3.2.3. LDz traffic control and safety systems

The technical equipment with signalling and locking communication systems of the LDz railway infrastructure as well as the locations of the train control units are provided in Annex 3 of the Network Statement.

3.2.4. Lists of the LDz railway infrastructure stations, passing points (block stations, track posts), and stop points

In accordance with Section 19 of the Railway Law, LDz Network consists of:

- 141 stations, of which 74 stations and 2 freight points are open to freight operations (reception and delivery of freight, loading/unloading, etc), (presented in Annex 5 of the Network Statement);
- 22 passing points (railway block stations and track posts) (presented in Annex 6 of the Network Statement);
- 128 stop points, 66 of which are opened for passenger alighting and boarding operations (presented in Annex 7 of the Network Statement).

(As amended by decision No. PP-1/1 of the Council of Presidents of 10 January 2019)

3.2.5. List of security posts

The security posts of the LDz railway infrastructure are defined in the "Regulation on security posts", approved by the Order No. D-3.1/98-2013 of 19 March 2013 "On Security Posts" (with amendments), which is published on the LDz website <u>www.ldz.lv</u>, in the section "Normative Documents of the Manager of the Public-Use Railway Infrastructure".

3.2.6. List of maintenance points of LDz wagons

LDz railway infrastructure contains 6 wagon technical maintenance points located in the following stations:

Jelgava, Daugavpils, Liepaja, Rezekne, Skirotava, Ventspils.

3.2.7. State border control and customs control stations and border crossing points

The state border crossing points, border control and customs control stations on the railway are defined in accordance with Cabinet Regulation No. 704 of 27 July 2010, <u>Regulations on the Border</u> <u>Crossing Points and Check-ups to be Performed Therein</u>, available on the website <u>www.likumi.lv</u>.

As of 1 January 2018, the following border crossing points are situated in the LDz railway infrastructure:

3.2.7.1. on the state border with the **Russian Federation:**

- Karsava;
- Zilupe;
- Rezekne Precu station (only for goods transported in freight trains);

- Luggage office of the Riga Railway Passenger station (only for goods transported in the luggage wagons of passenger trains);

3.2.7.2. on the state border with the **Republic of Belarus:**

- Indra;

- Daugavpils Precu station (only for goods transported in freight trains);

- Luggage office of the Riga Railway Passenger station (only for goods transported in the luggage wagons of passenger trains).

3.2.7.3. border crossing points where customs control is carried out:

for freight trains:

Indra, Karsava, Zilupe, Daugavpils Precu, Rezekne Precu stations,

for passenger trains:

Indra, Karsava, Riga Pasazieru, Zilupe stations.

3.3. Conditions and restrictions of the technical operation of the LDz railway infrastructure

3.3.1. Track gauge and clearances

The track gauge of the public-use railway network is 1 520 mm.

The track gauge of the narrow-gauge line Gulbene – Aluksne is 750 mm. The clearances are determined in accordance with the Latvian State Standard LVS 282:2000 "The clearances of railway construction approximation and rolling stock".

3.3.2. Axle load

The permitted axle load in the public-use railway network is 25.0 t.

3.3.3. Railway gradients

The maximum gradient of the 1st category tracks is 8.4 mm/m (line Daugavpils – Indra); The maximum gradient of the 2nd category tracks is 9.9 mm/m (line Zemitani – Skulte); The maximum gradient of the 3rd category tracks is 12.6 mm/m (line Gulbene – Plavinas);

3.3.4. Train traffic speed and basic requirements for rolling stock

In accordance with the Cabinet RegulationNo. 724 of 3 August 2010 "Regulations on Railway Technical Operation", the permitted train speed in the LDz railway infrastructure for passenger trains is 120 km/h, for freight trains – up to 90 km/h.

The limitations and characteristics of train traffic speed in the LDz railway infrastructure are determined in accordance with the Order No. D–1.14/117-2015 of 10 June 2015 "On the Determination of Train Traffic Speed" (with amendments), including:

- Annex 1 of the Order The permitted train traffic speeds on main and reception-departure tracks of the LDz infrastructure;
- Annex 2 of the Order List of the maximum permitted speed for suburban-area electric trains on main and station tracks;
- Annex 3 of the Order Terms of passage for six-axle and eight-axle gondola cars and tank wagons in the railway lines and stations;
- Annex 4 of the Order List of operational traction vehicles in the LDz infrastructure;
- Annex 5 of the Order List of stations with level crossings which are set up at the end of the station in a connection point or in a departure line and which must be crossed by the traction vehicle driver (engine driver) with a speed of up to 20 km/h ready to stop before a potential obstacle when the reception or departure of a train takes place while the entrance (route) or exit traffic light is red;
- Annex 6 of the Order List of infrastructure objects where the traffic speed of diesel locomotives 2TE10, 2TE116 and 2M62UM is limited;
- Annex 7 of the Order The permitted traffic speeds and main requirements that shall be observed when transporting self-propelled road machines;
- Annex 8 of the Order The permitted traffic speeds and main requirements that shall be observed when transporting non-self-propelled track machines and special-purpose rolling stock;

The Order is published on the LDz website <u>www.ldz.lv</u>, in the section "<u>Laws and regulations for</u> <u>public use railway infrastructure manager</u>".

3.3.5. Electrified lines

The LDz railway infrastructure has the following electrified districts:

- Riga Pasazieru station Jelgava;
- Tornakalns Tukums II;
- Riga Pasazieru station Zemitani Skulte;
- Riga Pasazieru station Aizkraukle;
- Zemitani Skirotava.

The voltage of the direct current in the electrified lines is 3.3 kV.

3.3.6. Maximum length and weight of trains

Standards for the length and weight of trains are provided in the Annex 4 of the Network Statement.

3.3.7. Distances between the registered objects of the LDz railway infrastructure

Distances between the registered objects of the LDz railway infrastructure are provided in the Annex 8.

3.3.8. Automatic locomotive signalisation system (ALSN)

Historically the 1520 mm track gauge railway system in Latvia has full interoperability with the railway systems of the neighbouring Member States of the European Union (EU) Lithuania and Estonia, as well as such non-EU countries as Russia and Belarus. The same interoperability also applies to the Class B automatic locomotive signalisation system specified in the Annex to the technical specification for interoperability (TSI). The new systems in these countries (for instance, KLUB system and VEPS system) are based on the automatic locomotive signalisation system standard and basically are the latest modifications thereof.

All dispatcher centralisation sections are electrified and equipped with automatic and semiautomatic blockage systems specified in Annex 3 to the Network Statement (also equipped with automatic blockage system) and track sections are equipped with the continuous automatic locomotive signalisation (ALSN) system.

Pursuant to Sub-paragraph 380.² of Cabinet Regulation No. 724 of 3 August 2010, traction units shall be equipped with ALSN, ETCS and similar devices or external specific transmission board modules (STM) of the signalisation system, if traction units are intended for use in properly equipped railway infrastructure. The ALSN system is described in the Annex to TSI as the Class B specific transmission module (STM). The technical requirements for the STM module are published on the website of the State Railway Technical Inspectorate available at <u>www.vdzti.gov.lv</u> under section "Laws and regulations", sub-section "Technical specifications for interoperability" under "Signalling".

The servicing of ALSN board units is performed by LDz Signalisation and Communication Department (TD) in regional control points according to the addresses specified in Annex 1 to the regulations approved by the decision of the Council of Presidents No. PP-31/494 of 18 December 2014, <u>Regulations Regarding the Use of Train and Section Radio Cmmunication Equipment, Two-way Park Loudspeaker Equipment</u> (hereinafter – Regulation No. PP-31/494). Regulations are published on the website of LDz available at <u>www.ldz.lv</u> under section "Laws and regulations for public-use railway infrastructure manager". TD address: Gogoļa iela 3, Riga, LV-1547, telephone: +371 67232240, fax: +371 67233444, e-mail: <u>td@ldz.lv</u>

Pursuant to Paragraph 476 of Cabinet Regulation No. 724 of 3 August 2010, the following documents are binding with regard to the procedures for the use of the ALS devices:

- Procedures approved by the order of LDz President No. D-3/269-2011 of 30 May 2011, <u>Procedures for Recording and Review of the Malfunctioning of the Automatic Locomotive</u> <u>Signalisation System of Traction Units and Locomotive Driver Vigilance Equipment</u> (hereinafter – Procedures No. D-3/269) published on the website of LDz available at <u>www.ldz.lv</u> under section "Laws and regulations for public-use railway infrastructure manager";
- Instructions approved by the order of LDz Vice President No. D-3.1./369-2012 of 30 May 2012, Instructions on Handling the Malfunctioning of Traction Unit Communication and Security Devices (hereinafter Instructions No. D-3.1./369) published on the website of LDz available at www.ldz.lv under section "Laws and regulations for public-use railway infrastructure manager".

3.3.9. Radio communication systems

Railway sections are equipped with train dispatcher communication means, inter-section communication means and other LDz internal communication means. The analogue radio communication means of trains operate in the frequency of 2.13-2.15 MHz and ensure continuous and safe two-way communication of the traction unit driver (locomotive driver) with the train dispatcher (within the range of dispatcher sections), station-masters on duty (within the range of track sections adjacent to the station) and other traction unit drivers (locomotive drivers located in the same section). At the end of 2019 and in 2020, LDz plans to carry out gradual transition from analogue communication to digital communication.

Radio communication devices installed in trains ensure continuous and safe two-way communication between the traction unit driver (locomotive driver) and train dispatcher (within the range of dispatcher sections), station-masters on duty (within the range of track sections adjacent to the station) and other traction unit drivers (locomotive drivers located in the same section).

Pursuant to Sub-paragraph 380.⁵ of Cabinet Regulation No. 724 of 3 August 2010, traction units shall be equipped with radio communication devices appropriate for use within a fully operational railway infrastructure.

The servicing of the train radio communication system is ensured by TD in regional control points and repair points according to the addresses listed in Annex 1 to the regulations approved by the decision of the Council of Presidents No. PP-31/494 of 18 December 2014, <u>Regulations Regarding the Use of Train and Section Radio Cmmunication Equipment</u>, <u>Two-way Park Loudspeaker Equipment</u>. Regulations are published on the website of LDz available at <u>www.ldz.lv</u> under section "Laws and regulations for public-use railway infrastructure manager".

Pursuant to Paragraph 476 of Cabinet Regulation No. 724 of 3 August 2010, the following documents are binding with regard to the procedures for the use of the radio communication system:

- Regulations approved by the decision of the Council of Presidents No. PP-31/494 of 18 December 2014, <u>Regulations Regarding the Use of Train and Section Radio</u> <u>Communication Equipment, Two-way Park Loudspeaker Equipment;</u>
- Instructions approved by the order of LDz Vice President No. D-3.1./369-2012 of 30 May 2012, Instructions on Handling the Malfunctioning of Traction Unit Communication and Security Devices (hereinafter Instructions No. D-3.1./369) published on the website of LDz available at www.ldz.lv under section "Laws and regulations for public-use railway infrastructure manager".

3.4. Legislative and operative documents of LDz

The legislative and operative documents of LDz and amendments thereto, which have been issued on the basis of Section 5, Paragraph 2.¹ of the Railway Law, are published on the LDz website <u>www.ldz.lv</u> under section "Laws and regulations for public-use railway infrastructure manager".

Information regarding capacity restrictions pursuant to point 15 of Annex VII (approved by Commission-delegated decision (EU) 2017/2075 of 4 September 2017) to Directive 2012/34/EU of the European Parliament and of the Council of 21 November 2012 establishing a single European railway area is published on the website of LDz available at <u>www.ldz.lv</u> under section "FOR BUSINESS. Infrastructure capacity restrictions".

4. REQUIREMENTS FOR OBTAINING AN OPERATING LICENCE AND A SAFETY CERTIFICATE

In order to obtain the right to use the public-use railway infrastructure, a company must obtain an operating licence and a safety certificate.

The requirements for obtaining an operating licence and a safety certificate are determined by the Railway Law (the version currently in force is available at <u>http://likumi.lv/</u>) and the legal acts issued on the basis of this law:

- Cabinet Regulation No. 558 of 16 August 2016, Regulations on the Licensing of Railway Operators (the version currently in force is available at http://likumi.lv/);
- Cabinet Regulation No. 168 of 10 March 2008, Regulations on the Procedure and Criteria for Issuing, Suspending and Revoking the Part A and Part B of a Safety Certificate (the version currently in force is available at <u>http://likumi.lv/</u>);
- European Commission Regulation No. 653/2007 of 13 June 2007 on the use of a common European format for safety certificates and application documents in accordance with Article 10 of Directive 2004/49/EC of the European Parliament and of the Council and on the validity of safety certificates delivered under Directive 2001/14/EC (the version currently in force is available at

http://eur-lex.europa.eu/legal-content/LV/TXT/?uri=CELEX%3A32007R0653).

5. INFORMATION REGARDING THE PERFORMER OF MANAGER'S ESSENTIAL FUNCTIONS

5.1. The amount of infrastructure charge for the access to the railway infrastructure of the infrastructure Manager currently in force is available on the website <u>www.lrn.lv</u>.

5.2. AS "LatRailNet" as the performer of essential functions of infrastructure manager took the following Board decisions on 30 June 2017:

1) No. JALP-1.3/05-2017 (minutes No. JALP-1.2/31-2017) "On Approval of Calculation Scheme of the Cost";

2) No. JALP-1.3/06-2017 (minutes No. JALP-1.2/32-2017) "On Approval of Collection Scheme of the Cost";

3) No. JALP-1.3/07-2017 (minutes No. JALP-1.2/33-2017) "On Approval of Scheme of Improvement of the Network of Public-Use Railway Infrastructure".

The calculation scheme of the cost is available here: <u>http://www.lrn.lv/tiesiskais-regulejums/shemas/</u>

The collection scheme of the cost is available here: <u>http://www.lrn.lv/tiesiskais-regulejums/shemas/</u>

The scheme for improvement of the network of public-use railway infrastructure is available here: <u>http://www.lrn.lv/tiesiskais-regulejums/shemas/</u>

The performer of essential functions of infrastructure manager Board decision No. JALP-1.3/04-2017 of 30 June 2017 "On Applying Commission Implementing Regulation (EU) 2015/909 of 12 June 2015 on the modalities for the calculation of the cost that is directly incurred as a result of operating the train service" is available here: <u>http://www.lrn.lv/ek-regula-909-piemorosana/</u>

The performer of essential functions of infrastructure manager Board decision No. JALP-1.3/01-2016 of 10 March 2016 "On Applying Commission Implementing Regulation (EU) 2015/909 of 12 June 2015 on the modalities for the calculation of the cost that is directly incurred as a result of operating the train service" is available here: <u>http://www.lrn.lv/lemums-par-pakapenisku-regulasprasibu-piemerosanu/</u> AS "LatRail Net", the performer of essential functions of infrastructure manager, has approved amendments:

1) on 29 September 2017 (minutes No. JALP-1.2/39-2017) to regulations of AS "LatRailNet" of 30 June 2017 No. JALP-7.6/03-2017 "Improvement Schemes of the Network of Public-Use Railway Infrastructure";

2) on 29 September 2017 (minutes No. JALP-1.2/39-2017) to regulations of AS "LatRailNet" of 30 June 2017 No. JALP-7.6/01-2017 "Chapter IX of the Cost Calculation Scheme";

3) on 14 December 2017 (minutes No. JALP-1.2/49-2017) to regulations of AS "LatRailNet" of 30 June 2017 No. JALP-7.6/02-2017 "Cost Collection Scheme";

4) on 19 January 2018 (minutes No. JALP-1.2/08-2018) to regulations of AS "LatRailNet" of 30 June 2017 No. JALP-7.6/02-2017 "Cost Collection Scheme";

5) on 26 Feburary 2018 (minutes No. JALP-1.2/17-2018) to regulations of AS "LatRailNet" of 30 June 2017 No. JALP-7.6/02-2017 "Cost Collection Scheme";

6) on 13 June 2018 (minutes No. JALP-1.2/34-2018) to regulations of AS "LatRailNet" of 30 June 2017 No. JALP-7.6/02-2017 "Cost Collection Scheme";

7) on 29 April 2019 (minutes. Nr.JALP-1.2/31-2019) to regulations of AS "LatRailNet" of 30 June 2017 No. JALP-7.6/01-2017 "Cost Calculation Scheme";

8) on 29 April 2019 (minutes. Nr.JALP-1.2/31-2019) to regulations of AS "LatRailNet" of 30 June 2017 No. JALP-7.6/02-2017 "Cost Collection Scheme";

9) on 17 June 2019 (minutes Nr.JALP-1.2/44-2019) to regulations of AS "LatRailNet" of 30 June 2017 No. JALP-7.6/01-2017 "Cost Calculation Scheme";

10) on 17 June 2019 (minutes Nr.JALP-1.2/44-2019) to regulations of AS "LatRailNet" of 30 June 2017 No. JALP-7.6/02-2017 "Cost Collection Scheme".

that are available here: http://www.lrn.lv/tiesiskais-regulejums/shemas/

(As amended by letter No. L-6.5.1/11-2018 of 29 March 2018 by AS "LatRailNet", letter No. L-6.3.1/08-2018 of 14 June 2018 by AS "LatRailNet" and letter No. L-6.3.1/70-2019 of AS "LatRailNet" dated 18 June 2019)

5.3. The list of railway transportation market segments where mark-ups are applied is included in the Infrastructure Charging Scheme.

5.4. The capacity allocation procedures and related time frames are laid down in Section 27 of the Railway Law, in Cabinet Regulation No. 472 of 15 July 2016, Regulations on the Capacity Allocation of the Public-Use Railway Infrastructure (hereinafter – Capacity Regulations), and in the capacity allocation scheme in force developed by the performer of the Manager's essential functions (hereinafter – Capacity Scheme), which is available at http://www.lrn.lv/tiesiskais-regulejums/shemas/.

The characteristics and restrictions of the available infrastructure capacity comply with the information provided by the Manager (including the information provided in Chapter 3 of the Network Statement) during the development of the infrastructure capacity allocation plan for the current time period.

5.5. The criteria applied in the infrastructure capacity allocation process:

5.5.1. the procedures according to which applicants may request infrastructure capacity are established in Chapter 2 of the Capacity Regulations and Chapter 2 of the Capacity Scheme;

5.5.2. the requirements applicable to applicants, including the requirements to ensure reasonable expected income for the Manager in the future, are specified in Section 27, Paragraph four of the Railway Law, as well as in the Capacity Regulations and Capacity Scheme. AS "LatRailNet", the performer of infrastructure manager essential functions, has approved (Minutes No. JALP-1.2/50-2018) amendments to AS "LatRailNet" 30 June 2017 Regulations No. JALP-7.6/01-2017, Charging scheme, that are available here: <u>http://www.lrn.lv/legal-framework/schemes/?lang=en;</u>

5.5.3. the schedule and procedures for the submission of applications and infrastructure capacity allocation, which are complied with when requesting information on the planning of the annual working timetable, are laid down in Section 27 of the Railway Law, Chapter 5 of the Capacity Regulations, and Chapters 3 and 6 of the Capacity Scheme;

5.5.4. the principles governing the coordination process and dispute resolution system are established in Chapter 3 of the Capacity Regulations and Chapters 2 and 7 of the Capacity Scheme;

5.5.5. the procedures to be followed and criteria to be applied in the case the infrastructure is congested are laid down in Chapter 4 of the Capacity Regulations and Chapters 2, 4, and 5 of the Capacity Scheme;

5.5.6. information on the restrictions of the use of the infrastructure complies with the information provided by the Manager (including the information provided in Chapter 3 of the Network Statement) during the development of the infrastructure capacity allocation plan for the current time period;

5.5.7. the conditions under which the previous levels of infrastructure congestion are taken into account when determining the capacity allocation priorities, are specified in Section 27, Paragraph three of the Railway Law, Chapters 2 and 5 of the Capacity Regulations, and Chapter 2 of the Capacity Scheme.

(As amended by letter No. L-6.3.1/13-2018 of 20 September 2018 by AS "LatRailNet")

5.6. The measures taken to ensure proper handling of freight traffic, international traffic, and requests for spare infrastructure capacity after the development of the annual working timetable are specified in Chapter 5 of the Capacity Regulations and Chapters 1 and 2 of the Capacity Scheme.

5.7. The application form for infrastructure capacity requests is available in Annex 1 to the Capacity Scheme.

5.8. The procedure for the allocation of the international train tracks is established in Chapter 6 of the Capacity Regulations and Chapters 1, 2, and 3 of the Capacity Scheme.

5.9. Currently, the specialised infrastructure status pursuant to Section 27³ of the Railway Law and the Capacity Regulations has not been assigned.

5.10. The criteria under which it is determined that train tracks are not being used are established in Section 12, Paragraph five of the Railway Law, Chapter 7 of the Capacity Regulations, and Chapter 4 of the Capacity Scheme.

5.11. The procedures for dispute resolution and complaint handling in relation to issues regarding access to the infrastructure and services are included in Chapter 7 of the Capacity Scheme in accordance with Paragraph 25 of the Capacity Regulations.

5.12. On 20 February 2018, agreement No. 8.1.1/10-2018 on cooperation, dividing infrastructure capacity over more than one network, was concluded between AS "LatRailNet" and the Transport Safety Administration of Lithuania (Lietuvos Transporto saugos administracija) that is available here: <u>http://www.lrn.lv/tiesiskais-regulejums/starptautiskas-vienosanas/</u> (*As amended by letter No. L-6.5.1/11-2018 of 29 March 2018 by AS "LatRailNet"*)

6. INFORMATION REGARDING OPERATORS OF SERVICE FACILITIES

6.1. Operator of a service facility — LDz services

6.1.1. The registration number and registered office of LDz are specified in Section 2.1 of the Network Statement.

6.1.2. service "technical maintenance of freight wagons"

Information regarding LDz service is available on the website of LDz available at <u>www.ldz.lv</u> under section "*BIZNESAM. Kravas vagoni (Apkalpes vietas operatora pakalpojumi)*" (LV).

6.1.3. services "processing of wagons", "processing of trains" and "processing of local wagons" Information regarding LDz service is available on the website of LDz available at <u>www.ldz.lv</u> under section "*BIZNESAM. Kravas vagoni (Apkalpes vietas operatora pakalpojumi)*" (LV).

6.1.4. service "repair works of traction unit ALS board devices"

service "repair works of traction unit ALS board devices" is provided in the extent and according to periodicity specified in Annex 10 to Instruction No. D-3.1./369 "Functional Testing of ALSN Devices" Information regarding LDz service "repair works of traction unit ALS board devices" will be available on the website of LDz <u>www.ldz.lv</u> under section "*Biznesam. Vilces līdzekļu borta ierīces*" (LV).

(As amended by decision No. PP-26/169 of the Council of Presidents dated 17 June 2019)

6.1.5. service "repair works of traction unit radio communication board devices"

service "repair works of traction unit radio communication board devices" is provided in the extent and according to periodicity specified in Annex 2 to Regulation No. PP-31/494
"Measures and Periodicity for the Technical Maintenance of Radio Communication Devices". Information regarding LDz service "repair works of traction unit radio communication board devices" will be available on the website of LDz www.ldz.lv under section "*Biznesam. Vilces līdzekļu borta ierīces*" (LV).

(As amended by decision No. PP-26/169 of the Council of Presidents dated 17 June 2019)

6.2. Other service facilities connected to the LDz railway infrastructure

The following information about service facilities has been received from operators of service facilities.

6.2.1. **Service facility operator** – Joint Stock Company Baltijas Ekspresis, registration number: 41203009997, legal address: Dzintaru iela 20A, Ventspils, Latvia, LV-3602, e-mail: <u>be@asbe.lv</u>.

Joint Stock Company Baltijas Ekspresis in the capacity of a service facility operator provides the following services at Depo iela 17, Ventspils:

- technical maintenance of TA-2 ČME-3, TEM-2, 2M62 un 2TE116 series diesel locomotives;
- technical maintenance of TA-3 ČME-3 and TEM-2 series diesel locomotives;
- technical repair of TR-1 ČME-3 series diesel locomotives;
- ensuring locomotive preservation and diesel engine regime (heating) during the halt of the locomotives;
- drawing up of route sheets for locomotive brigades;
- locomotive equipping services (sand, cooling water).

Pursuant to Sub-paragraph 5.6.3 of Cabinet Regulation No. 244, information is available on the website of Joint Stock Company Baltijas Ekspresis available at <u>www.asbe.lv</u> under section "Services provided by the service facility operator".

6.2.2. **Service facility operator** – Joint Stock Company Pasažieru vilciens, registration number: 40003567907, registered office: Turgeņeva iela 14, Riga, Latvia, LV-1050, e-mail: <u>pv@pv.ldz.lv</u>.

Joint Stock Company Pasažieru vilciens is the service facility operator at **Daugavpils** and **Rēzekne** ticket offices ensuring the drawing up of transport documents intended for international passenger

transportation. More detailed information regarding Joint Stock Company Pasažieru vilciens is available on the website available at <u>www.pv.lv</u> under section "Information for passengers", "Trade of international tickets".

6.2.3. Service facility operator – Limited Liability Company "LDz ritošā sastāva serviss", registration number 40003788351, legal address: Gogoļa Street 3, Riga, Latvia, LV-1050, e-mail: <u>ldz rss@ldz.lv</u>.

The following services are provided at **service facilities: technical maintenance of diesel locomotives, maintenance of locomotives in reserve base, and equipping diesel locomotives.**

Services: **technical maintenance of diesel locomotives, and equipping of diesel locomotives** is provided at the following structural units of SIA "LDZ ritošā sastāva serviss":

- Riga Locomotive Repair Centre Krustpils Street 24, Riga.
- Jelgava Department of Riga Locomotive Repair Centre Prohorova Street 30, Jelgava.
- Liepāja Department of Riga Locomotive Repair Centre Brīvības Street 103, Liepāja.
- Daugavpils Locomotive Repair Centre 2. Preču Street 30, Daugavpils.
- Rezekne Department of Daugavpils Locomotive Repair Centre Lokomotīvju Street 23, Rezekne.

Service maintenance of locomotives in reserve base:

• Rēzekne base of Daugavpils Locomotive Repair Centre – Lokomotīvju Street 23, Rēzekne.

Pursuant to Section 12¹ Paragraph Two of the Railway Law, and pursuant to Sub-clause 5.6.3 of Cabinet of Ministers Regulations No. 244 "Regulations On Contents of Network Overview of Public-Use Railway Infrastructure", information on services is available in a website: https://rss.ldz.lv/lv/content/apkalpes-vietas-operatora-pakalpojumi.

(As amended by letter No. RSS-6.4.2./142-2018 of 19 April 2018 by SIA "LDz ritošā sastāva serviss")

6.2.4. **Service facility operator** – *Joint Stock Company "Daugavpils lokomotīvju remonta rūpnīca", registration number 40003030219, legal address: Marijas Street 1, Daugavpils, Latvia, LV-5404, e-mail address: <u>info@dlrz.lv</u>.*

Pursuant to the requirements of Article 3, and 5.6 of Cabinet of Ministers Regulation No. 244 "Regulations on Contents of Report of Public-Use Railway Infrastructure Network", information on the services is placed, and available on the company's website: http://www.dlrr.lv/index.php/lv/rolling-stock/citi-pakalpojumi.

(As amended by letter No. 01/44 dated 26 April 2018 of AS "Daugavpils lokomotīvju remonta rūpnīca")

6.2.5. Service facility operator – Limited Liability Company "PortRail", registration number 50103854091, juridiskā adrese: Eksporta Street 15 k-1, Riga, Latvia, LV-1045, e-mail address: portrail@portrail.lv.

Limited Liability Company "PortRail", unified registration number 50103854091 (hereinafter – Company) is the manager of railway infrastructure that has been registered with the Railway Infrastructure (Railway Track) Register under state registration index 566 (hereinafter – Railway Infrastructure).

Pursuant to Section 5 Paragraph 3 of the Railway law, the use of railway infrastructure, its services, and closing conditions is comparable to the service facility, and the manager of railway infrastructure has obligations prescribed for the operator of service facility, and provisions of Section 5.1, 11.2, 12.1 Paragraphs 2, 3, and 4, and Section 12.2 of the Railway Law are applied.

Information in regard to the access to the railway infrastructure, and in regard to provision of services in the railway infrastructure, as well as information on the service fee is available in electronic form, free of charge, on the website:

http://www.rto.lv/lv/pakalpojumi/infrastruktura/portrail/. (As amended by letter No. 02/618 of 31 July 2018 by SIA "PortRail")

6.2.6. Service facility operator – Limited Liability Company "PortRailTrans", registration number 40103957792, juridiskā adrese: Eksporta Street 15 k-1, Riga, Latvia, LV-1045, e-mail address: portrail@portrailtrans.lv.

Limited Liability Company "PortRailTrans", unified registration number 40103957792 (hereinafter – Company) is the manager of railway infrastructure that has been registered with the Railway Infrastructure (Railway Track) Register under state registration index 487 (hereinafter – Railway Infrastructure).

Pursuant to Section 5 Paragraph 3 of the Railway law, the use of railway infrastructure, its services, and closing conditions is comparable to the service facility, and the manager of railway infrastructure has obligations prescribed for the operator of service facility, and provisions of Section 5.1, 11.2, 12.1 Paragraphs 2, 3, and 4, and Section 12.2 of the Railway Law are applied.

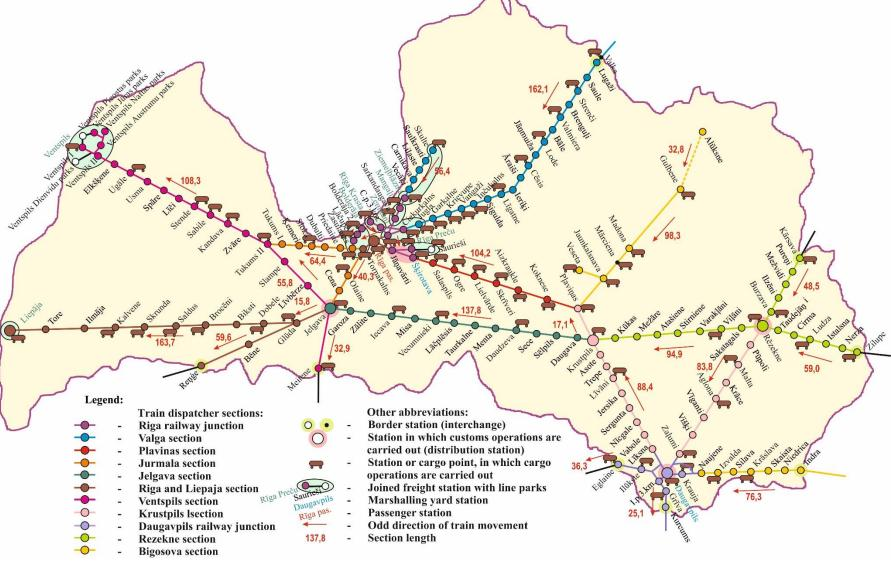
Information in regard to the access to the railway infrastructure, and in regard to provision of services in the railway infrastructure, as well as information on the service fee is available in electronic form, free of charge, on the website:

http://www.rto.lv/lv/pakalpojumi/infrastruktura/portrailtrans/. (As amended by letter No. 02-11/18 of 31 July 2018 by SIA "PortRailTrans")

7. SAMPLE AGREEMENT FOR THE CONCLUSION OF A FRAMEWORK AGREEMENT BETWEEN THE PERFORMER OF THE MANAGER'S ESSENTIAL FUNCTIONS AS WELL AS THE INFRASTRUCTURE MANAGER, IF THEIR SCOPE OF ACTIVITY IS CONCERNED, AND THE APPLICANT

Sample agreement for the conclusion of a framework agreement between the performer of the manager's essential functions, as well as the infrastructure manager, if their scope of activity is concerned, and the applicant is forbidden due to the reason that the performer of the manager's essential functions does not offer the conclusion of such agreement. The proposal of concluding a separate agreement and the necessity for concluding such agreement shall be reviewed in accordance with the procedures laid down in laws and regulations.

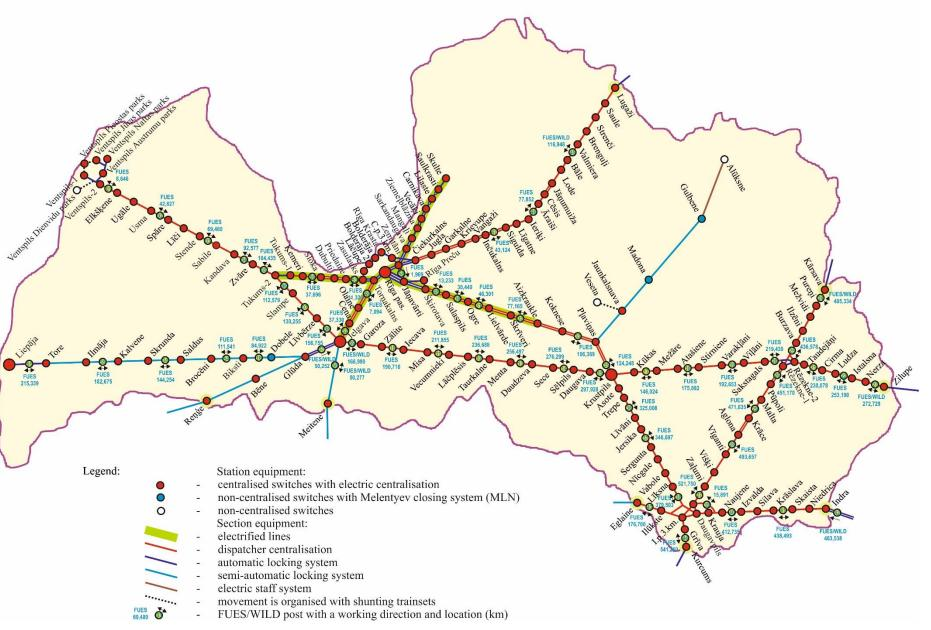
Organisation scheme of Latvian railway train movement and cargo operations



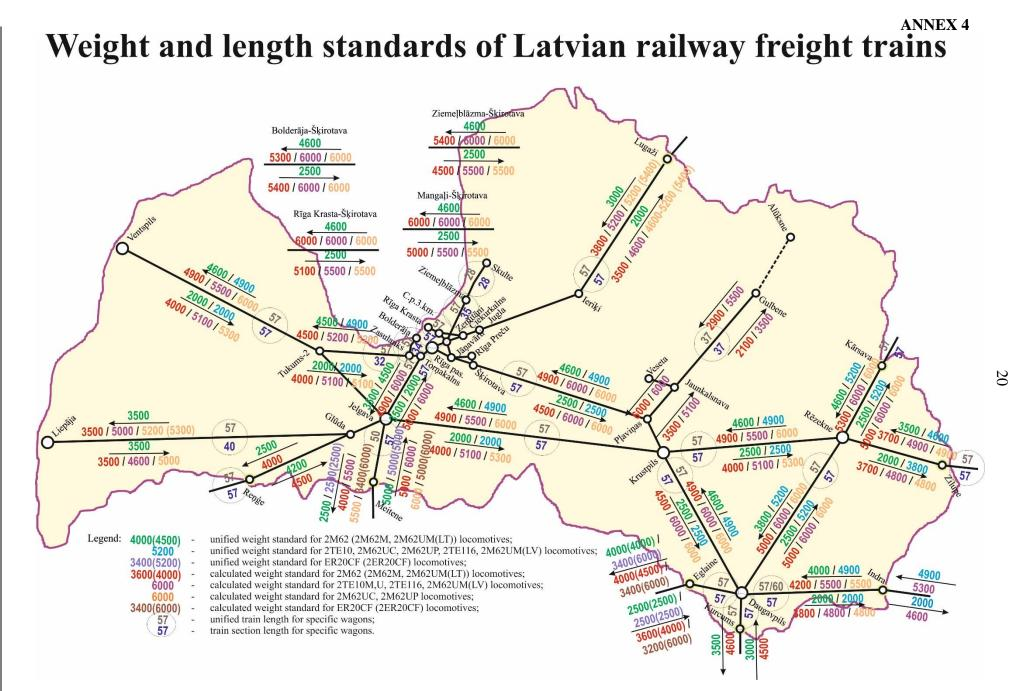
ANNEX 2 Allocable traffic capacity of railway sections and conditions of movement intensity * - number of trains coordinated Note: with the possibilities of neighbouring railways (37-113)/(14)* [15/13]/[4/3]* [12/12]/[10/11]* Rīga Krasta -Čiekurkalns Zasulauks -IlleQ (38 (31 - 113)Bolderāja 162.1 [0/0] 38/37] (75)[21/21][41/41] [0/0] 108,3 [2/2][7/7] 0/01 (35)(8)[0/0] 113 [2/2] [5/5] [24/25] [5/5] 98.3 (32)/(11)* [0/0]/[0/0]* (113)Veseta 0/0 [38/38] 2/2 (26)[34/34] Skirotava [13/13]/[11/11]* [0/0] 48.5 (10)[24/24] 104,2 28/28 (27)(31)/(16)* [3/3] Liepaja [4/4] [19/19] [3/3]/[1/1]* [8/8] [12/12]17,1 [27/27] [17/17] [15/15]* [37/37] 1018 137,8 (28)163,7 59,6 Pel $(18)/(5)^*$ [0/0] 94.9 32.9 [0/0]/[0/0]* 28/28] (37)Tilup 59,0 83.8 [8/8]/[5/5]* [0/0] Renie (15)/(1)(40 [10/10] [0/0]/[0/0]* [6/5] [1/1]/[1/1]* [34/34] (39)/(4)(44)/(33)* border station (interchange) Legend: 0 [0/0]/[0/0]* [1/1]/[1/1]* (10)allocable traffic capacity of a section (pairs of freight trains) [5/5]/[4/4]* [34/34]/[32/32] [4/4] amount of passenger and freight train movement as foreseen [17/17] by the current train movement timetable (odd/even direction), regardless of technological breaks for road repair works amount of passenger and freight train movement with interchange [4/4]76.3 [17/17] crossing as foreseen by the current train movement timetable (odd/even direction), regardless of technological breaks for road repair works $(37)/(0)^*$ odd direction of train movement [0/0]/[0/0] 137,8 section length [1/1]/[0/0]

18

Equipment of Latvian railway sections



ANNEX 3



LIST OF RAILWAY STATIONS

- 1. Aglona
- 2. Aizkraukle
- 3. Aluksne
- 4. Araisi
- 5. Atasiene
- 6. Bale
- 7. Bene
- 8. Biksti
- 9. Bolderaja (with parks: Bolderaja I, Bolderaja II)
- 10. Brenguli
- 11. Broceni
- 12. Burzava
- 13. Carnikava
- 14. Cena
- 15. Cesis
- 16. Ciekurkalns
- 17. Cirma
- 18. Daudzeva
- 19. Daugava
- 20. Daugavpils (with parks: Daugavpils Pasazieru, Daugavpils D parks, Daugavpils Skirosanas)
- 21. Dobele
- 22. Dubulti
- 23. Eglaine
- 24. Elkskene
- 25. Garkalne
- 26. Garoza
- 27. Gluda
- 28. Griva
- 29. Gulbene
- 30. Iecava
- 31. Ieriki
- 32. Ilguciems
- 33. Ilmaja
- 34. Ilukste
- 35. Ilzeni
- 36. Incukalns
- 37. Indra
- 38. Istalsna
- 39. Izvalda
- 40. Jāņmuiža
- 41. Jaunkalsnava

- 42. Jelgava (with Jelgava II park)
- 43. Jersika
- 44. Jugla
- 45. Kalvene
- 46. Kandava
- 47. Karsava
- 48. Kemeri
- 49. Koknese
- 50. Kraslava
- 51. Krauja
- 52. Krievu sala
- 53. Krievupe
- 54. Krustpils
- 55. Kukas
- 56. Kurcums
- 57. Lacplesis
- 58. Lacupe
- 59. Lici
- 60. Lielvarde
- 61. Liepaja
- 62. Ligatne
- 63. Liksna
- 64. Lilaste
- 65. Livani
- 66. Livberze
- 67. Lode
- 68. Ludza
- 69. Lugazi
- 70. Madona
- 71. Malta
- 72. Mangali
- 73. Meitene
- 74. Menta
- 75. Mezare
- 76. Mezvidi
- 77. Misa
- 78. Naujene
- 79. Nerza
- 80. Nicgale
- 81. Niedrica
- 82. Ogre
- 83. Olaine
- 84. Plavinas
- 85. Priedaine
- 86. Pureni
- 87. Renge

- 88. Rezekne I
- 89. Rezekne II (with A park)
- 90. Riga Krasta
- 91. Riga Pasazieru (with parks: Tornakalns, Vagonu parks)
- 92. Riga Precu
- 93. Sabile
- 94. Sakstagals
- 95. Salaspils
- 96. Saldus
- 97. Sarkandaugava
- 98. Saule
- 99. Saulkrasti
- 100. Sauriesi
- 101. Sece
- 102. Selpils
- 103. Sigulda
- 104. Silava
- 105. Skaista
- 106. Skirotava (with parks: A, C, and Janavarti)
- 107. Skriveri
- 108. Skrunda
- 109. Skulte
- 110. Slampe
- 111. Sloka
- 112. Spare
- 113. Stende
- 114. Stirniene
- 115. Strenci
- 116. Taudejani
- 117. Taurkalne
- 118. Tore
- 119. Trepe
- 120. Tukums I
- 121. Tukums II
- 122. Ugale
- 123. Usma
- 124. Vabole
- 125. Valmiera
- 126. Vangazi
- 127. Varaklani
- 128. Vecaki
- 129. Vecumnieki
- 130. Ventspils (with parks: Ventspils I, Ventspils II, Ventspils Austrumu, Ventspils Naftas, Ventspils Juras)
- 131. Veseta
- 132. Viganti

(As amended by decision No. PP-1/1 of the Council of Presidents of 10 January 2019)

133.

134.

135. 136.

137.

138.

139. 140.

141.

Vilani Viski

Zalite

Zalumi

Zilupe Zvare

Zasulauks Zemitani

Ziemelblazma

State Joint Stock Company LATVIJAS DZELZCEĻŠ

LIST OF RAILWAY PASSING POINTS (RAILWAY BLOCK STATIONS AND TRACK POSTS)

- 1. B.s. on the 8th km.
- 2. B.s. on the 223rd km.
- 3. T.p. on the 1st km.
- 4. T.p. on the 3rd km.
- 5. T.p. on the 5th km.
- 6. T.p. on the 8th km.
- 7. T.p. on the 14th km.
- 8. T.p. on the 191st km.
- 9. T.p. on the 192nd km.
- 10. T.p. on the 383rd km
- 11. T.p. on the 387th km.
- 12. T.p. on the 401st km.
- 13. T.p. on the 524th km.
- 14. T.p. Inčupe
- 15. T.p. Kleperova
- 16. T.p. Krāce
- 17. T.p. Pūpoli
- 18. T.p. Valka
- 19. P.p. on the 3rd km.
- 20. P.p. Asote
- 21. P.p. Kalniena
- 22. P.p. Sergunta

LIST OF RAILWAY STOP POINTS

- 1. S.p. on the 210th km*
- 2. S.p. on the 256th km*
- 3. S.p. on the 50th km^*
- 4. S.p. on the 525th km*
- 5. S.p. on the 7th km*
- 6. S.p. Acone*
- 7. S.p. Airite*
- 8. S.p. Alotene
- 9. S.p. Apgulde*
- 10. S.p. Apsani *
- 11. S.p. Apsupe*
- 12. S.p. Ardava*
- 13. S.p. Asari
- 14. S.p. Atgazene
- 15. S.p. Auce
- 16. S.p. Auri*
- 17. S.p. BA Turiba
- 18. S.p. Babite
- 19. S.p. Balozi
- 20. S.p. Baltezers
- 21. S.p. Berzupe*
- 22. S.p. Birze (narrow gauge)
- 23. S.p. Birze*
- 24. S.p. Blidene*
- 25. S.p. Brakski*
- 26. S.p. Brasa
- 27. S.p. Briezi*
- 28. S.p. Brigi
- 29. S.p. Bulduri
- 30. S.p. Cesvaine
- 31. S.p. Ciemupe
- 32. S.p. Cukurfabrika
- 33. S.p. Dalbe
- 34. S.p. Darzini
- 35. S.p. Daugmale
- 36. S.p. Degas*
- 37. S.p. Dendrarijs
- 38. S.p. Depo
- 39. S.p. Dimzas*
- 40. S.p. Dole
- 41. S.p. Dorupe*
- 42. S.p. Dunduri (narrow gauge)

- 43. S.p. Durbe*
- 44. S.p. Dzelzava*
- 45. S.p. Dzintari
- 46. S.p. Dzukste*
- 47. S.p. Eglupe
- 48. S.p. Elste*
- 49. S.p. Gaisma
- 50. S.p. Garciems
- 51. S.p. Gardene*
- 52. S.p. Garupe
- 53. S.p. Gauja
- 54. S.p. Goba*
- 55. S.p. Ikskile
- 56. S.p. Imanta
- 57. S.p. Jaundubulti
- 58. S.p. Jaungulbene*
- 59. S.p. Jaunogre
- 60. S.p. Jaunolaine
- 61. S.p. Josta*
- 62. S.p. Jumprava
- 63. S.p. Kaibala
- 64. S.p. Kalngale
- 65. S.p. Kalsnava
- 66. S.p. Kegums
- 67. S.p. Kisupe
- 68. S.p. Krimunas*
- 69. S.p. Kudra
- 70. S.p. Kudraine*
- 71. S.p. Laci*
- 72. S.p. Lasupe*
- 73. S.p. Lielupe
- 74. S.p. Ligciems*
- 75. S.p. Lubiste*
- 76. S.p. Lutrini*
- 77. S.p. Majori
- 78. S.p. Malnava*
- 79. S.p. Marciena
- 80. S.p. Mazeleja*
- 81. S.p. Medupe*
- 82. S.p. Melluzi
- 83. S.p. Melturi
- 84. S.p. Mezciems*
- 85. S.p. Milzkalne
- 86. S.p. Muldakmens
- 87. S.p. Ozolnieki

- 88. S.p. Ozolsala
- 89. S.p. Pabazi
- 90. S.p. Padone*
- 91. S.p. Paparde (narrow gauge)
- 92. S.p. Parogre
- 93. S.p. Penkule*
- 94. S.p. Platone*
- 95. S.p. Pravini*
- 96. S.p. Pumpuri
- 97. S.p. Pure*
- 98. S.p. Purini
- 99. S.p. Putani*
- 100. S.p. Puze*
- 101. S.p. Robeznieki*
- 102. S.p. Rudbarzi*
- 103. S.p. Rumbula
- 104. S.p. Ruzi*
- 105. S.p. Saulkalne
- 106. S.p. Seda
- 107. S.p. Sieksate*
- 108. S.p. Silciems
- 109. S.p. Smarde
- 110. S.p. Spigana*
- 111. S.p. Staburags*
- 112. S.p. Stameriene (narrow gauge)
- 113. S.p. Sventa*
- 114. S.p. Tadaiki*
- 115. S.p. Tiraine
- 116. S.p. Umernieki (narrow gauge)
- 117. S.p. Vadakste*
- 118. S.p. Vagonu parks
- 119. S.p. Vainava*
- 120. S.p. Vaivari
- 121. S.p. Vecdaugava
- 122. S.p. Vejini (narrow gauge)
- 123. S.p. Vezukrogs*
- 124. S.p. Viesturi*
- 125. S.p. Zalvezers*
- 126. S.p. Zilani*
- 127. S.p. Zolitude
- 128. S.p. Zvejniekciems
- Notes: * stop points are preserved.

DISTANCES BETWEEN THE REGISTERED OBJECTS OF THE LDZ RAILWAY INFRASTRUCTURE

	Ľ) Distance (k	(m)		I	Distance (k	(m)
Name	Passenger train traffic	Freight train traffic	Service train and locomotive traffic	Name	Passenger train traffic	Freight train traffic	Service train and locomotive traffic
Ventspils – T	ukums I	[108 km	Tukums II -	– Jelgava		56 km
Ventspils I park	_			Tukums II			
Ventspils II park	5	5	5	S.p. Pravini*	11	17	11
Elkskene	7	7	7	Slampe	6		6
S.p. Puze*	11	17	11	S.p. Dzukste*	5		5
Ugale	6		6	S.p. Apsupe*	4	19	4
Usma	10	10	10	Livberze	10		10
Spare	7	7	7	S.p. Brakski*	7	20	7
Lici	11	11	11	Jelgava	13	-	13
	8	8	8				
Stende	7	7	7	Jelgava – F	Krustpils		138 km
Sabile	7		7	Jelgava	2	2	2
S.p. Ligciems*	5	12	5	Jelgava II park	12	12	12
Kandava	5			Garoza			
S.p. Pure*		13	5	Zalite	8	8	8
Zvare	8		8	Iecava	10	10	10
Tukums II	11	11	11	Misa	11	11	11
Ventspils Juras park				S.p. on the 210th km*	3	9	3
Ventspils Naftas park	3	3	3	Vecumnieki	6		6
Venstpils Austrumu	3	3	3	S.p. Birze*	9		9
park Ventspils II park	3	3	3	S.p. Goba*	4	16	4
Ventspils I park					3		3
Venstpils Austrumu park	5	5	5	Lacplesis			

State Joint Stock Company LATVIJAS DZELZCEĻŠ Statement of the Public-Use Railway Infrastructure for 2018/2019

Name Distance (km) Distance (km) Name $\frac{1}{10}$	I		N = 4 = = =		Со		on of ANN	
Lacplesis 9 9 9 9 Taurkalne 11 <td></td> <td>Ľ</td> <td>Distance (k</td> <td>m)</td> <td></td> <td>]</td> <td>Distance (k</td> <td>m) </td>		Ľ	Distance (k	m)]	Distance (k	m)
9 9 9 9 Taurkalne 11	Name	Passenger train traffic	Freight train traffic	Service train and locomotive traffic	Name	Passenger train traffic	Freight train traffic	Service train and locomotive traffic
Taurkaine II III III <thiii< th=""> III <thiii< th=""> <t< td=""><td>Lacplesis</td><td>0</td><td>0</td><td>0</td><td>Liksna</td><td>7</td><td>7</td><td>7</td></t<></thiii<></thiii<>	Lacplesis	0	0	0	Liksna	7	7	7
Menta 5 9 5 S.p. on the 256th km* 4 4 3 3 3 Daudzeva 8 8 8 8 8 3 3 3 3 Sece 9	Taurkalne				T.p. on the 383rd km			
S.p. on the 256th km* 4 9 4 T.p. on the 387th km 3 3 3 Daudzeva 8 8 8 8 9	Menta		11		S.p. Mezciems*		5	
Daudzeva 8 8 8 8 8 8 9<	S.p. on the 256th km*		9		T.p. on the 387th km		2	
Sece 9 15 9 S.p. Staburags* 6 6 Paugavpils Pasazieru par 9 9 9 Selpils 7 7 7 7 Paugavpils Pasazieru par 9 9 9 Daugava 11	Daudzeva		0		Daugavpils Pasazieru parl	3	3	5
S.p. Staburags* 9	Sece		8					76 km
Normality Normality <t< td=""><td>S.n. Staburags*</td><td>9</td><td>15</td><td>9</td><td></td><td></td><td></td><td></td></t<>	S.n. Staburags*	9	15	9				
T T <tht< th=""> <tht< th=""> <tht< th=""></tht<></tht<></tht<>		6	10	6		9	9	9
Krustpils 11 11 11 Krustpils B B Krustpils 9 9 P.p. Asote 9 9 Repe 12 12 Livani 11 11 Jersika 10 10 P.p. Sergunta 7 7 Nicgale 6 12 S.p. Ruzi* 12	Scipiis	7	7	7	Krauja	2	2	2
Krustpils Naujene	Daugava	11	11	11	T.p. on the 401st km	6	6	6
Krustpils – Daugavpils 89 km S.p. Putani* 12 6 Krustpils 9 9 9 6 6 6 6 6 Krustpils 9 9 9 9 9 6 10	Krustpils				Naujene			
Krustpils 9 12 <th12< th=""> <th13< th=""> <th13< th=""></th13<></th13<></th12<>	Krustpils – I	Daugavpil	s	89 km	S.p. Putani*		12	
9 9 9 9 9 9 9 4	Krustpils				Izvalda	6		6
Nicgale 8 8 8 8 8 8 9 12 <th13< th=""> <th14< th=""></th14<></th13<>		9	9	9	Silava	4	4	4
Livani 12 12 12 12 12 12 12 12 Livani 11 11 11 11 11 11 7 7 7 Jersika 10 10 10 10 10 10 8 8 8 P.p. Sergunta 7 7 7 7 5 5 Nicgale 6 6 6 10 10 10 S.p. Ruzi* 12 12 12 12 12		8	8	8		9	9	9
Jersika 11 11 11 11 11 11 7 7 7 P.p. Sergunta 10 10 10 10 10 10 88 5 5 5 5 5 5 5 5 5 5 5 5 2 2 2 2 2 2 2 2 2 2 2 2 2 2 3 <	_	12	12	12		12	12	12
Index Index <th< td=""><td>Livani</td><td>11</td><td>11</td><td>11</td><td>Skaista</td><td>7</td><td>7</td><td>7</td></th<>	Livani	11	11	11	Skaista	7	7	7
P.p. Sergunta 7 7 7 10 Indra 5	Jersika	10	10	10	Niedrica	8	8	8
Nicgale 6 6 S.p. Robeznieki* 7 S.p. Ruzi* 12 6 Indra-exp. 2 2	P.p. Sergunta	7	7	7	Indra			5
S.p. Ruzi* 12 Indra–exp. (State border)	Nicgale		/		S.p. Robeznieki*		7	
	S.p. Ruzi*		12			2		2
Vabole	Vabole	6					<u>I</u>	<u>ı</u>
5 5 5 5 5 Liksna	Liksna	5	5	5				

	Distance (km)					
Name	Passenger train traffic	Freight train traffic	Service train and locomotive traffic			
Riga Pasazieru	ı – Krustj	pils	129 km			
Riga Pasazieru		_				
S.p. Vagonu parks/ Vagonu parks	2	2	2			
Janavarti	2	2	2			
S.p. Daugmale	2	4	2			
Skirotava A park	2		2			
S.p. Gaisma	2		2			
S.p. Rumbula	1		1			
S.p. Darzini	2	10	2			
S.p. Dole	3		3			
	2		2			
Salaspils	5		5			
S.p. Saulkalne	5		5			
S.p. Ikskile	5	16	5			
S.p. Jaunogre	1		1			
Ogre	1		1			
S.p. Parogre	4		4			
S.p. Ciemupe	6	17	6			
S.p. Kegums	6		6			
Lielvarde	5		5			
S.p. Kaibala						
S.p. Jumprava	6	21	6			
S.p. Dendrarijs	4		4			
Skriveri	6		6			

Continuation of ANNEX 8							
	Distance (km)						
Name	Passenger train traffic	Freight train traffic	Service train and locomotive traffic				
Skriveri	6		6				
S.p. Muldakmens	6	10	6				
Aizkraukle	4	12	4				
Koknese	12	12	12				
S.p. Alotene	8	18	8				
Plavinas	10		10				
S.p. Ozolsala	9	17	9				
Krustpils	8		8				
Skirotava	2	2	2				
Skirotava C park							
Skirotava C park	2						
Janavarti	2	2	2				
Krustpils – Rez	ekne II p	ark	95 km				
Krustpils							
S.p. Zilani*	4	13	4				
Kukas	9	10	9				
Mezare	11	11	11				
Atasiene	11	11	11				
Stirniene	16	16	16				
	8	8	8				
Varaklani	10	10	10				
Vilani	14	14	14				
Sakstagals	10	10	10				
B.p. on the 223rd km	2	2	2				
Rezekne II park							

Statement of the Public-Use Railway Infrastructure for 2018/2019

31

Continuation of ANNEX 8

	Distance (km)				
Name	Passenger train traffic	Freight train traffic	Service train and locomotive traffic		
– Rezekne State b	-		59 km		
Rezekne II park	2	2	2		
Rezekne II A park		-			
	- 5	5	5		
Taudejani	- 5	5	5		
Cirma			5		
	12	12	12		
Ludza	- 9	9	9		
Istalsna			,		
	- 11	11	11		
Nerza	- 6		6		
S.p. Brigi		11	0		
	5		5		
Zilupe	4	4	4		
Zilupe–exp.	+	-	4		
(State border) State border	– Karsava	<u> </u>			
Reze		•	49 km		
Karsava–exp.					
(State border)	5	5	5		
Karsava	2		2		
S.p. Malnava*	- 6	8	6		
Pureni		ρ			
Mezvidi	8	8	8		
Ilzeni	10	10	10		
D	7	7	7		
Burzava	7	7	7		
T.p. Kleperova	4	4	4		
Rezekne I					
KCZCKIIC I					

Continuation of ANNEX 8							
	I	Distance (ki					
Name	Passenger train traffic	Freight train traffic	Service train and locomotive traffic				
Rezekne – D	augavpil	8	84 km				
Rezekne I park	11	11	11				
T.p. Pupoli	11	11	11				
Malta	8	8	8				
S.p. Vainava*	8	12	8				
T.p. Krace	4		4				
S.p. Zalvezers*	6		6				
S.p. Apsani *	4	15	4				
Aglona	5		5				
S.p. Ardava*	5	8	5				
_	3	o	3				
Viganti	7	7	7				
Viski	6		6				
S.p. Medupe*	5	11	5				
Zalumi	5		5				
S.p. Kudraine*	2	7	2				
T.p. on the 524th km	1		1				
S.p. on the 525th km*	4	5	4				
Daugavpils Skirosanas park	4		4				

Co	ntinuatio	n of ANN	EX 8
	Ι	Distance (ki	m)

	D	istance (k	m)
Name	Passenger train traffic	Freight train traffic	Service train and locomotive traffic
Daugav Kunouma St			25 km
Kurcums – Si augavpils Skirosanas	late bord	er	
park	1.	4	4
P.p. on the 3rd km	2.	3	3
Griva	2.	12	12
Kurcums	2.	6	6
Kurcums–exp. (State border)	2.	U	0
State border Dauga	-	_	36 km
Eglaine–exp.	·		
(State border)	5	5	5
Eglaine	7	7	7
Ilukste	6		6
S.p. Sventa*	5	11	5
.p. on the 191st km	1	1	1
p. on the 192nd km		1	
S.p. on the 7th km*	2	6	2
T.p. on the 5th km	4		4
P.p. on the 3rd km	2	2	2
gavpils Pasazieru parl	4	4	4
Track post on t		zm	
Track post on the Track post o			6 km
.p. on the 524th km	1.	1	1
.p. on the 14th km			
Γ.p. on the 401st km	1.	5	5

Name	Passenger train traffic	Freight train traffic	Service train and locomotive traffic
Riga Pasazier	va	43 km	
Riga Pasazieru	3	3	3
Tornakalns	2		2
S.p. Atgazene	1	5	1
S.p. BA Turiba	2	5	2
B.s. on the 8th km			
S.p. Tiraine			1
S.p. Balozi	4	14	4
S.p. Jaunolaine	5		5
Olaine	4		4
S.p. Dalbe	7	12	7
Cena	5		5
S.p. Ozolnieki	3		3
S.p. Cukurfabrika	4	9	4
Jelgava	2		2
Jelgava – 1	Liepaja		180 km
Jelgava			
S.p. on the 50th km*	7		7
S.p. Viesturi*	2	16	2
S.p. Dorupe*	4		4
Gluda	3		3
S.p. Laci*	5	13	5
Dobele	8	10	8
DODUC			

Distance (km)				Continuation of ANNEX 8 Distance (km)				
Name	Passenger train traffic	Freight train traffic	Service train and locomotive traffic	Name	Passenger train traffic	Freight train traffic	Service train and locomotive	
Dobele	7		7	Jelgava – Meitene	e – State b	order	33 km	
S.p. Gardene*		21		Jelgava				
S.p. Berzupe*	6	21	6	S.p. Dimzas*	- 8		8	
Biksti	8		8	S.p. Platone*	6		6	
S.p. Josta*	8		8	S.p. Vezukrogs*	3	28	3	
S.p. Blidene*	11	27	11	S.p. Briezi*	- 4		4	
Broceni	8		8	S.p. Mazeleja*	- 3		3	
Saldus	6	6	6	Meitene	- 4		4	
S.p. Lutrini*	7		7	Meitene–exp. (State border)	5	5	5	
S.p. Lasupe*	4	28	4	Riga Pasazieru – bord		State	166 km	
S.p. Airite*				Riga Pasazieru				
Skrunda	10		10	Zemitani	- 4	4	4	
S.p. Sieksate*	6		6	Ciekurkalns	2	2	2	
S.p. Rudbarzi*	8	23	8	Jugla	4	4	4	
Kalvene	9		9	S.p. Baltezers	7	13	7	
Ilmaja	11	11	11	Garkalne	6		6	
S.p. Padone*	6		6	Krievupe	6	6	6	
S.p. Durbe*	3	19	3	Vangazi	- 5	5	5	
S.p. Tadaiki*	3		3	Incukalns	6	6	6	
Tore	7		7	S.p. Eglupe	- 3		3	
Liepaja	16	16		13	4			
* v					- 6		6	

	Distance (km)					
Name	Passenger train traffic	Freight train traffic	Service train and locomotive traffic			
Sigulda						
Ligatne	11	11	11			
Ieriki	10	10	10			
S.p. Melturi	4	10	4			
Araisi	6	-	6			
Cesis	9	9	9			
	5	5	5			
Janmuiza	7	7	7			
Lode	9	9	9			
Bale	7	7	7			
Valmiera	8	8	8			
Brenguli	12	12	12			
Strenci	3	12	3			
S.p. Seda		14				
Saule	11		11			
Lugazi	9	9	9			
T.p. Valka**	2	2	2			
Lugazi–exp.	0	0	0			
(State border) 65 km						
Tornakalns park	1.	4	4			
Zasulauks						

C	Continuation of ANNEX 8 Distance (km)					
Name	Passenger train traffic	Freight train traffic	Service train and locomotive traffic			
Zasulauks						
S.p. Depo	1		1			
S.p. Zolitude	- 1		1			
S.p. Imanta	- 1	10	1			
S.p. Babite	3		3			
Priedaine	4		4			
S.p. Lielupe	2		2			
S.p. Bulduri	- 1		1			
-	- 3	8	3			
S.p. Dzintari	- 1		1			
S.p. Majori	- 1		1			
Dubulti	2		2			
S.p. Jaundubulti	- 1		1			
S.p. Pumpuri	- 1		1			
S.p. Melluzi	2	10	2			
S.p. Asari						
S.p. Vaivari	- 1		1			
Sloka	3		3			
S.p. Kudra	- 5	9	5			
Kemeri	4		4			
S.p. Smarde	10		10			
S.p. Milzkalne	- 7	21	7			
	- 4		4			
Tukums I	- 3	3	3			
Tukums II						

	I	Distance (k	m)	Continuation of ANNEX Distance (km)			
Passenger train traffic		Freight train traffic	Service train and locomotive traffic	Name	Passenger train traffic	Freight train traffic	Service train and locomotive traffic
Zemitani – Skulte 52 km		52 km	Ciekurkalns –	Riga Kra	5 km		
Zemitani				Ciekurkalns			
S.p. Brasa	2	2	2	S.p. Brasa	2	2	2
Sarkandaugava	1	1	1	T.p. on the 3rd km	1	1	1
Mangali	3	3	3	Riga Krasta	2	2	2
Ziemelblazma	3	3	3	Gluda – Renge -	- State bo	order	60 km
S.p. Vecdaugava	3	5	3	Gluda			
Vecaki	2		2	S.p. Krimunas*	7	29	7
S.p. Kalngale	3	12 -	3	S.p. Auri*	6		6
S.p. Garciems	4		4	S.p. Apgulde*	- 4		4
S.p. Garupe	2		2	S.p. Penkule*	5		5
Carnikava	3		3	Bene	7		7
S.p. Gauja	2	2	2		- 11		11
	- 5	5	5	S.p. Auce	- 13	30	13
Lilaste S.p. Incupe	6	6	6	S.p. Vadakste*	6		6
T.p. Incupe	- 2	_	2	Renge Renge–exp.	- 1	1	1
S.p. Pabazi	- 3	5	3	(State border)			
Saulkrasti	2		2	Zasulauks –	Bolderaja	a	9 km
S.p. Kisupe	- 3	8	3	Zasulauks	- 3	3	3
S.p. Zvejniekciems	3	-	3	3 Lacupe	3	3	3
Skulte				Bolderaja II park	- 3	3	3
				Bolderaja I park		5	5
					1		1

2

2

Lacupe

Ilguciems***

	E	Distance (k	m)			ANN Distance (k	NEX 8 m)
Name	Passenger train traffic	Freight train traffic	Service train and locomotive traffic	Name	Passenger train traffic	Freight train traffic	Service train and locomotive
Riga Precu – Ergli**** 91		9 km	Plavinas –	- Gulbene		98 km	
Riga Precu	F		5	Plavinas			0
S.p. Acone*	5	9	5	S.p. Spigana*	9	19	9
Sauriesi****	4		4	Jaunkalsnava	10		10
Janavarti				S.p. Kalsnava*	6	26	6
Riga - Precu	3	3	3	S.p. Marciena	- 7		7
Skirotava A park				Madona	- 13		13
Riga - Precu	3	3	3	S.p. Cesvaine	- 14		14
Zemitani –	Skirotava	l	4 km	S.p. Dzelzava*	- 8		8
Zemitani				S.p. Degas*	7	53	7
Janavarti	4	4	4	S.p. Jaungulbene*	7		7
	Track post on the 191st km - Track post on the 524st km*****		10 km	S.p. Elste*	7		7
Track post on the T.p. on the 191st km	5248t KII			Gulbene	10		10
T.p. on the 1st km	1	1	1	Jaunkalsnava - Veseta		a	14 km
S.p. Lubiste*	4	6	4	Jaunkalsnava			
T.p. on the 8th km	2		2	Veseta	- 14	14	14
T.p. on the 383rd km	3	3	3		<u> </u>	<u> </u>	1
T.p. on the 192nd km							
_	1	1	1				
T.p. on the 1st km		1					

				Continuation of ANNEX 8			
	Distance (km)			-	Distance (km)		
Name	Passenger train traffic	Freight train traffic	Service train and locomotive traffic	Name	Passenger train traffic	Freight train traffic	Service train and locomotive traffic
Daugavpils junction branch lines				Gulbene – Alul	Gulbene – Aluksne***** 33		
T.p. on the 387th km	3	3	3	Gulbene	4		
Daugavpils Skirosanas	3	3	5	S.p. Birze (narrow gauge)	4		4
Daugavpils D park	1	1	1	S.p. Purini	2	14	2
Daugavpils Pasazieru	1	-		S.p. Stameriene	4		4
Daugavpils Pasazieru	3	3	3	P.p. Kalniena	6		6
Daugavpils Skirosanas				S.p. Dunduri	1		1
T.p. on the 5th km	2	2	2	S.p. Paparde	3	19	3
Griva	_			S.p. Umernieki	4		4
Rezekne junction branch lines			S.p. Vejini	5		5	
Rezekne II park	2	2	2	Aluksne	5		
Rezekne I park	3	3	3	Bolderaja – K	rievu sal	a	
B.s. on the 223rd km				Bolderaja II park	4	4	4
Rezekne I park	3	3	3	Krievu sala			
T.p. Kleperova							
Rezekne II park	2	2	2				

Notes:

* – stop points are preserved. In order to begin passenger handling, it is necessary to harmonise their opening with the Directorate of the Real Estate of LDz.

** T. p. Valka – the distance must be calculated from all LDz stations to the station Lugazi + 2 km (plus 2 km). Wagon passing was performed from the direction of the station Valga.

*** - the section Lacupe - Ilguciems open only for the shunting working;

**** – traffic is open in the section between the Skirotava (A and Janavarti parks) and Riga Precu. The section Riga Precu – Sauriesi open only for the shunting working;

***** – traffic is open in the section between the Track post on the 191st km and Track post on the 383rd km;

***** – narrow gauge railway line.

(As amended by decision No. PP-1/1 of the Council of Presidents of 10 January 2019)